



#### CHICHESTER DISTRICT COUNCIL



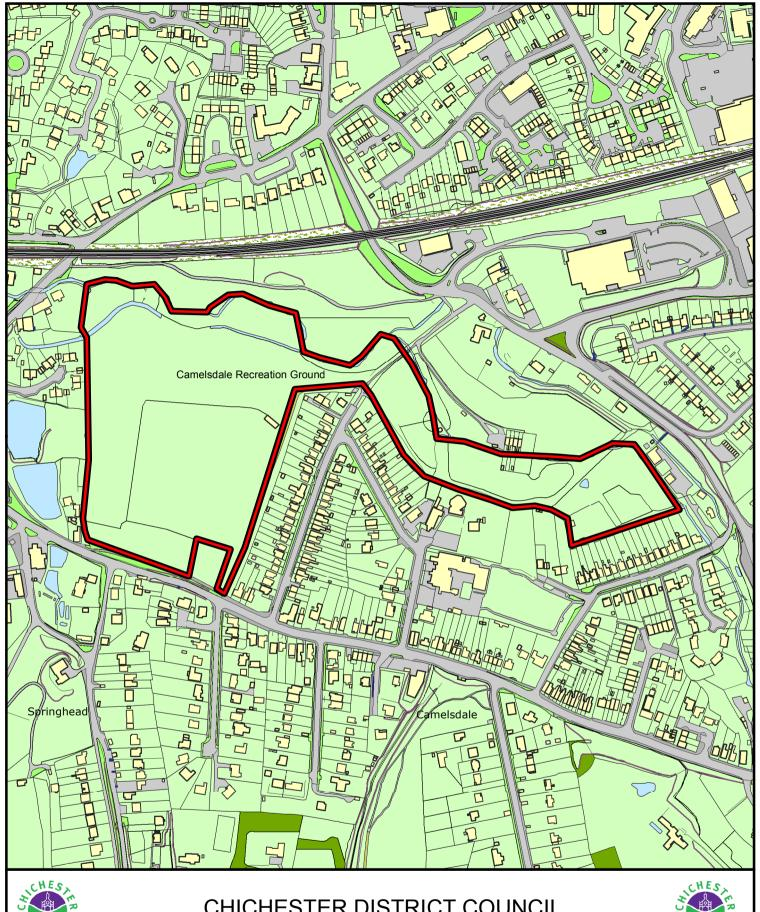
Location Fishbourne Playing Field

## CDC PSPO – Control of Dogs 2017 - Fouling of Land by Dogs

Scale: 1:2,520 Plan 2 Date: 25/01/2017 Author: Mark Jennings









Scale: 1:3,700

#### CHICHESTER DISTRICT COUNCIL

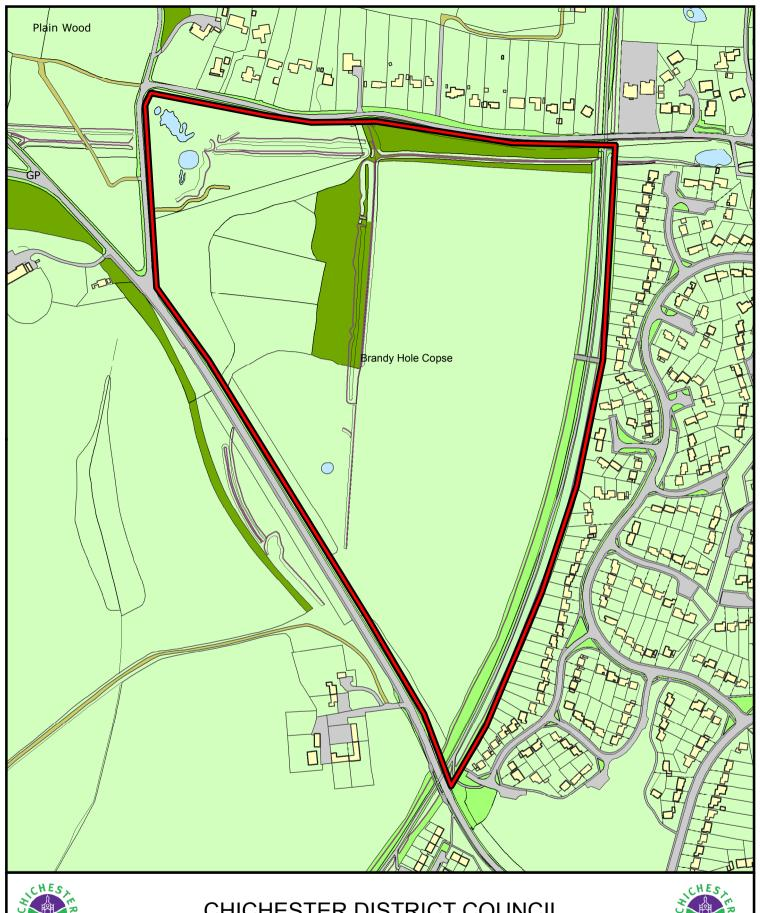


**Camelsdale Recreation Ground** Location

### CDC PSPO - Control of Dogs 2017 - Fouling of Land by Dogs

Plan 4 Date: 25/01/2017 Author: Mark Jennings







#### CHICHESTER DISTRICT COUNCIL

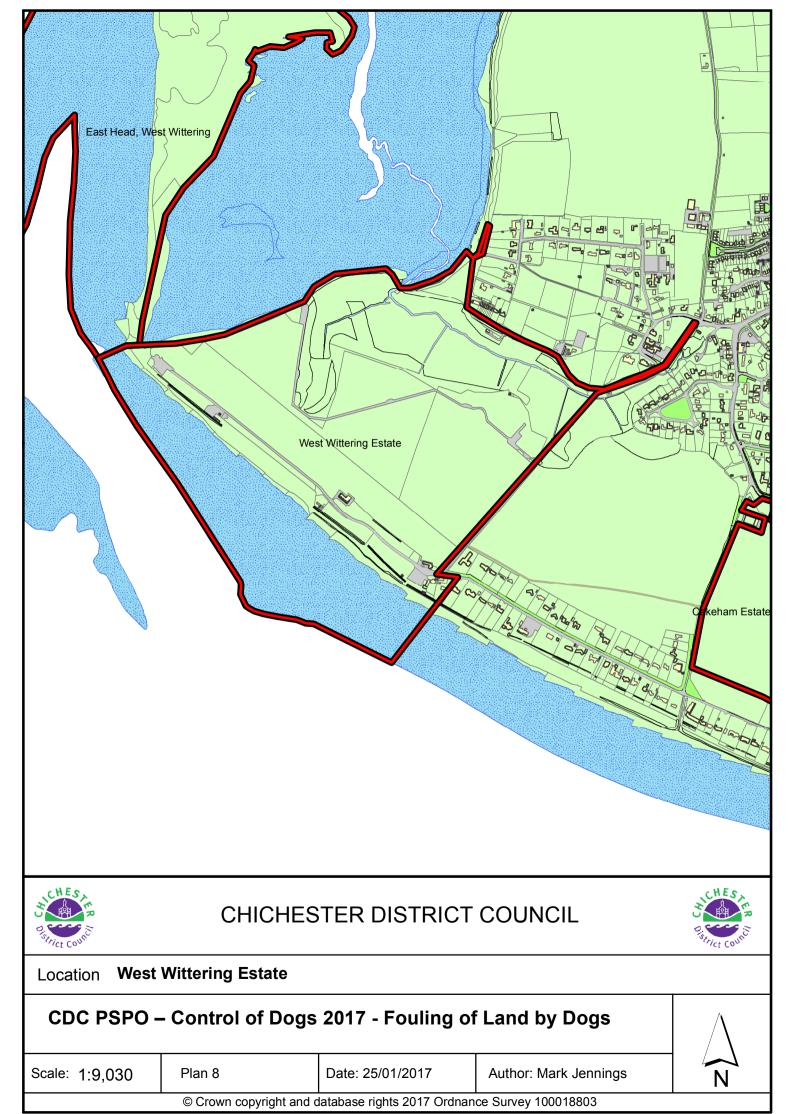


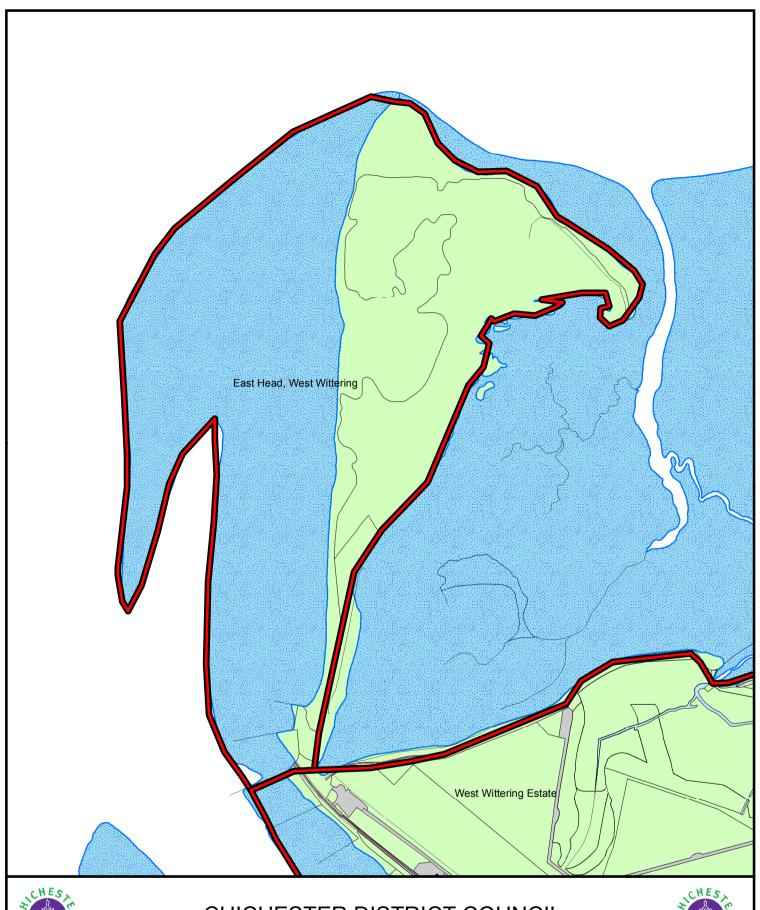
**Brandy Hole Copse** Location

# CDC PSPO - Control of Dogs 2017 - Fouling of Land by Dogs

Scale: 1:3,810 Plan 6 Date: 25/01/2017 Author: Mark Jennings









### CHICHESTER DISTRICT COUNCIL



Location East Head, West Wittering

### CDC PSPO - Control of Dogs 2017 - Fouling of Land by Dogs

 Scale: 1:5,910
 Plan 9
 Date: 25/01/2017
 Author: Mark Jennings





Location Cakeham Estate

## CDC PSPO – Control of Dogs 2017 - Fouling of Land by Dogs

Scale: 1:3,970 Plan 10 Date: 25/01/2017 Author: Mark Jennings





